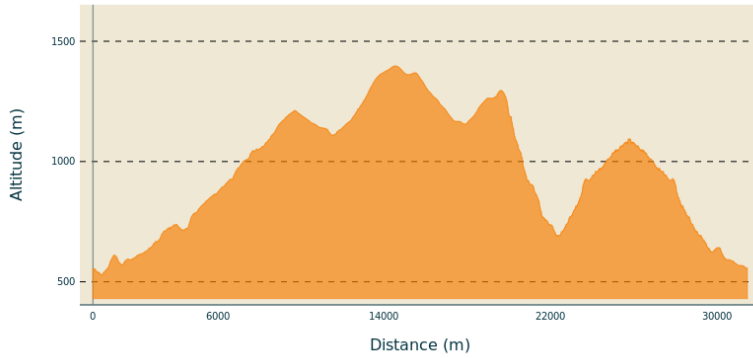


Beaume Drobie red trail

Pays Beaume Drobie - VALGORGE



Altimetric profile



Min elevation 528 m Max elevation 1397 m

Useful information

Practice : Trail

Duration : 3 h 30

Length : 31.5 km

Trek ascent : 1735 m

Difficulty : Very hard

Type : Loop

Themes : Event, Châtaigneraie, Sommet et points de vue


Trek

Departure : Salle de la Pourette, Valgorge

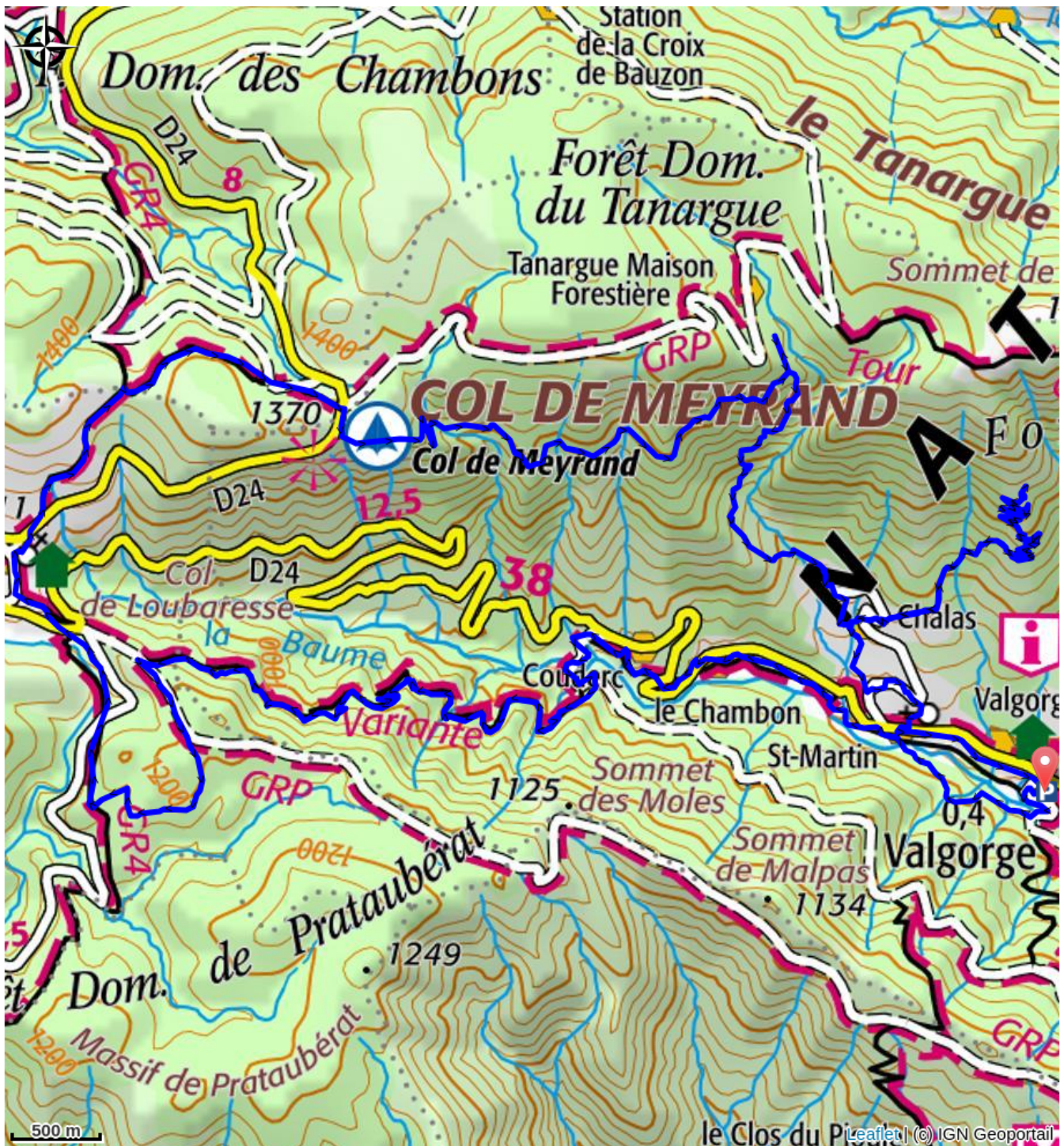
Arrival : Salle de la Pourette, Valgorge

Markings :  Trail

Cities : 1. VALGORGE 2. LOUBARESSE 3. BORNE

P - From the car park, follow the trail signs  .

For this circuit, follow the red dots (32) all along the trail.



! Advices

You can get water from the village of Loubaresse.
Be careful towards the end of this trail - some Alpine-type sections can be very technical.

How to come ?

Access

From Les Vans (38 km) reach Joyeuse (24 km) and follow the D203 towards Valgorge.

Advised parking

Salle de la Pourette, Valgorge

 **Information desks**

Office de tourisme des Cévennes d'Ardèche

contact@cevennes-ardeche.com

<https://www.cevennes-ardeche.com/>